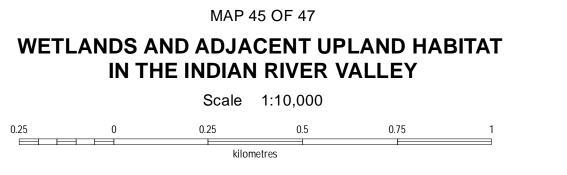
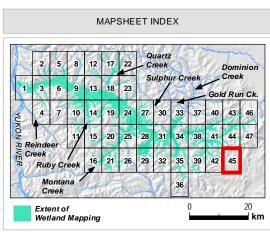



LEGEND

Wetland Class	Cover Type	Basemap Features
Bog <b>(B)</b>	VF Vegetated forested	Watercourse
	VN Vegetated non-forested	Contour (20 m interval)
Fen <b>(F)</b>	Minor disturbance by anthropogenic activities to vegetation	
Marsh (M)	and/or soils at surface, but with limited to no alteration to the underlying materials/landforms such as is the case for polygons classified as NU.	Label Polygon ID
Swamp (S)	Species Code	_ل_ 254
Shallow water (W)	Sw White spruce W Alaska birch	M7W3
	Sb Black spruce TS Tall shrub	~~~~
Non-vegetated	A Aspen LS Low shrub	Wetland/species 1 Wetland/specie
urban/anthropogenic (NU)	B Balsam poplar HE Herbaceous	decile decile



Universal Transverse Mercator Projection Zone 7 N North American Datum 1983 Original Page Size 24" x 36"





Government

Contours and watercourses provided by Natural Resources Canada (CanVec) and are mapped at a scale of 1:50,000. Contains information licensed under the Open Government Licence – Canada.